

5. Points labelled "T" define the beginning and end of boundary segments.

LOT 4

LOT 5

LOT 6

LOT 7

LOT 8

LOT 1

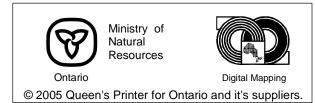
LOT 12

to an intersection.

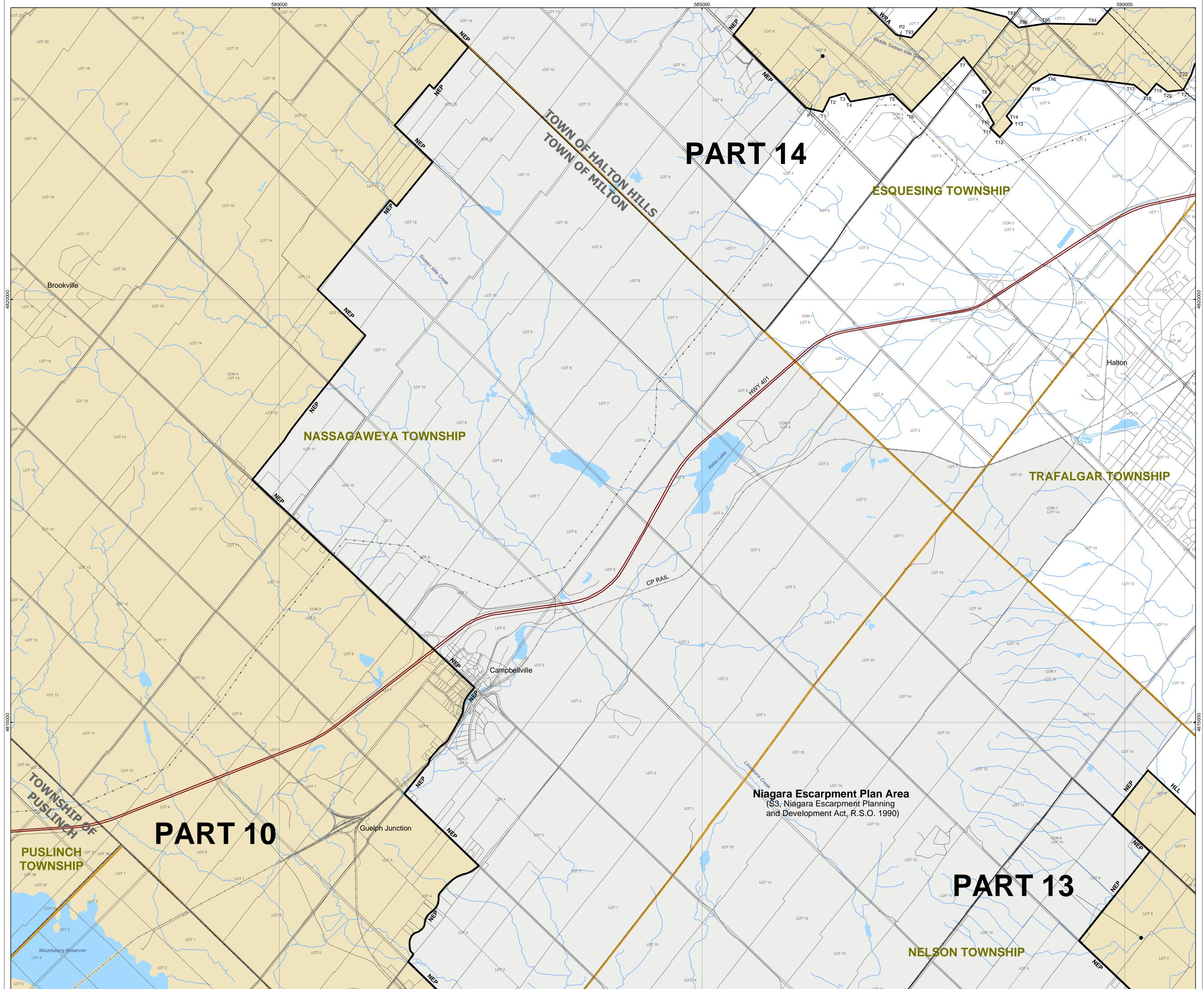
This plan was compiled from data sets supplied by the Natural Resource Values and Information System (NRVIS), Niagara Escarpment Commission and Land Information Ontario. Produced by: Office of the Surveyor General

CAUTION: THIS IS NOT A PLAN OF SURVEY DATE COMPLETED: FEBRUARY 2005

PLAN OF THE BOUNDARY OF THE PROTECTED COUNTRYSIDE



Sheet 31 of 57



LOT 1

NES.

MUNICI

HANTI

<

10N

LOT 2

LOT 3

LOT 4

ON

0A

HALTON

LOT

LOT 5

LOT 6

10 MN ON

LOT 15

NES

LOT 14

LOT 13

LOT 11

LOT

LOT 12

LOT 12

TONI OF MILTON

Kilbride

LOT 7

CITY

O

S,

LOT 8

LOT 6

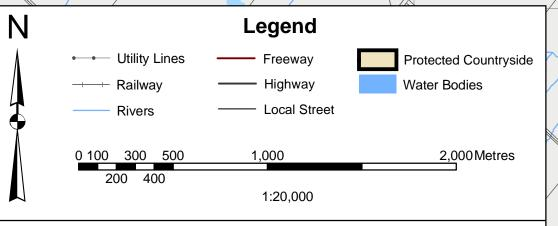
LOT 5

CIT

LOT 10

LOT 8

J OF BURLINGTON



LOT 8

LOT 6

- NOTE: Where necessary, all limits are extended to an intersection unless noted otherwise.
- **ORM** Denotes Oak Ridges Moraine Area Oak Ridges Moraine Conservation Act 2001, O.Reg 1/02

LOT 7

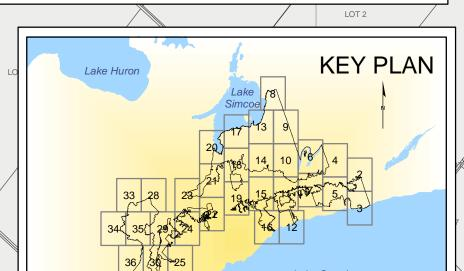
LOT 9

LOT 8

CON 4 LOT 8

- NEP Denotes Niagara Escarpment Plan Area as shown on Niagara Escarpment Plan maps 1 to 9, signed and dated by Mark Frawley, Director, Niagara Escarpment Commission on February 22, 2005 and filed in the Office of the Niagara Escarpment Commission, 232 Guelph Street, Georgetown, Ontario and those lands added to the Niagara Escarpment Plan under subsection 19 (1) of the Niagara Escarpment Planning and Development Act.
 - The Niagara Escarpment Plan designation boundaries shown on this map are approximate and subject to confirmation through site inspection and the application of the "Interpretation of Boundaries" section of the Niagara Escarpment Plan.

WE Denotes Water's Edge
CLC Denotes Centreline of
Creek/River
CLR Denotes Centreline of Road
LL Denotes Lot Line
HLL Denotes Half Lot Line
QLL Denotes Quarter Lot Line



EAST FLAMBOROUGH TOWNSHIP

LOT 8

CON 10 LOT 9

LOT 10

LOT 6

LOT 7

LOT 8

CON 11

LOT 10

LOT 11

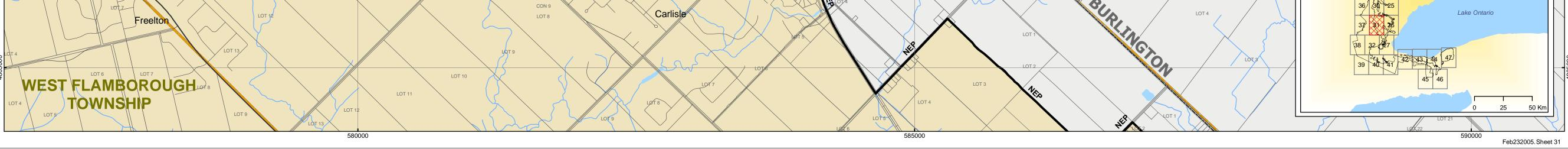
LOT 9

LOT 3

LOT 3

Prcional

CIT



Flamboro